

CORRELATION CHART 3 PART II

SW 8/11-1 ← 15 km → 8/12-1 ← 24 km → 8/9-1 ← 34 km → 9/4-4 ← 43 km → 18/11-1 NE

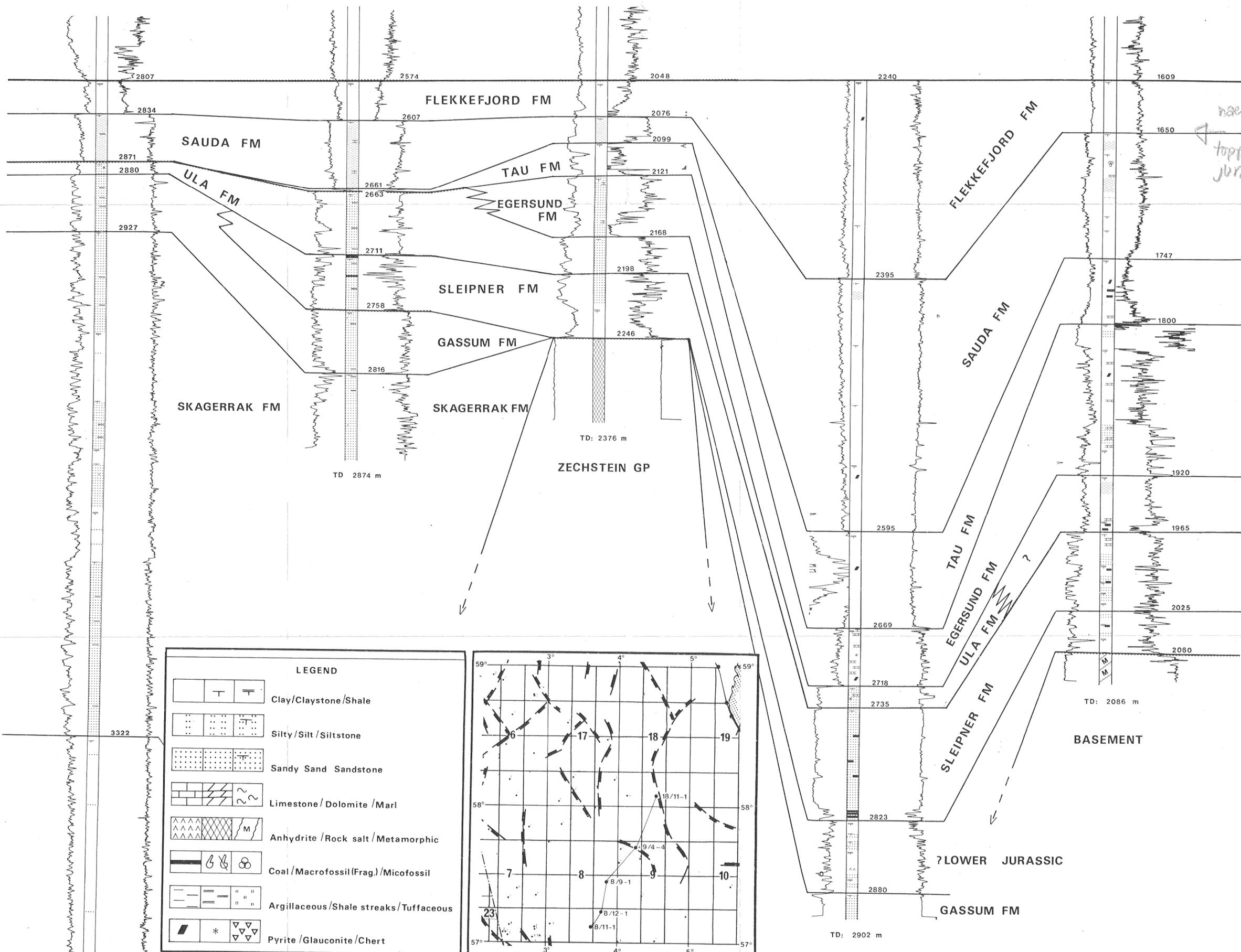
GR mb. KB ITT

GR mb. KB ITT

GR mb. KB ITT

GR mb. KB ITT

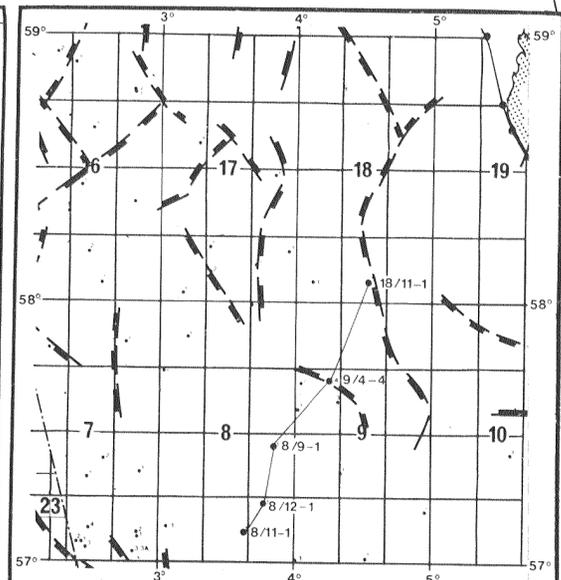
GR mb. KB ITT



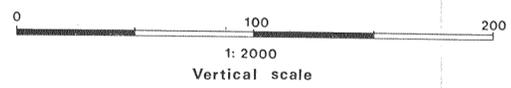
naer
topp
jords

LEGEND

	Clay/Claystone/Shale
	Silty/Silt/Siltstone
	Sandy Sand Sandstone
	Limestone/Dolomite/Marl
	Anhydrite/Rock salt/Metamorphic
	Coal/Macrofossil(Frag.)/Micofossil
	Argillaceous/Shale streaks/Tuffaceous
	Pyrite/Glaucinite/Chert



SMITH BANK FM



TD: 3810 m i TRIASSIC